# Wireless Charging and Tracking of Public Transportation using Wireless Sensor Network

Dr.K. Ilamathi<sup>1</sup>, S. Mohana<sup>2</sup>, R. Meenakshi<sup>3</sup>, K. Lakshmi Keerthi<sup>4.</sup> <sup>1</sup>Assistant Professor, Department of ECE, RMD engineering college <sup>234</sup> UG students, Department of ECE, RMD engineering college

*Abstract* - Street transportation is significantly utilized transportation. Utilization of vehicles is definitely expanded and the days because of this electric vehicle are begun to execute in our country. Even government is begun to energize the electric vehicle developers. Also, rail route need for the petroleum and diesel are increased. Now it's gotten digitized in our country. In this undertaking a thought was recommended that to digitize the street transportation to limit the traffic in the vehicle level itself and to discover the area of public vehicle through remote communication. To digitize the getting tickets for the movement here we utilizing a ticket reader. Through that we can get tickets in safe manner. In this venture people tally have been determined and made that to show.

#### I.INTRODUCTION

Transportation is one of the areas that is confronting different difficulties because of natural concerns These worries incorporate the exhaustion of nonrenewable energy sources, a dangerous atmospheric deviation, and neighborhood contamination. In this situation, battery-fueled electric vehicles (EVs) could be an appropriate answer for alleviate ecological issues.

These are wheeled vehicles that utilization an electric engine that is controlled by a battery for impetus. They should be re-energized at home or at a public charging station, where three principle levels of charging are utilized, contingent fundamentally upon the charge rate. For the reasons for this paper, an EV will be a vehicle provided with power from a battery, to separate from electric trains or trolleybuses, which are vehicles provided with power straightforwardly from the framework through overhead wires.

Specifically, EVs don't produce nearby contamination, and they have a well-to-wheel energy productivity that

is considerably more huge than that of interior ignition vehicles (ICVs). Be that as it may, EVs present support to-grave natural effects, particularly because of the utilization of lithium batteries. The assembling stage compares to the most not worthy natural weight of EV'S fundamentally in the poisonousness classes due to the utilization of metals in the battery pack. To address these issues, it is critical to limit power misfortunes in the battery and create legitimate reusing devices.

Notwithstanding these issues, EVs can decrease CO2 emanations with the majority of the age blend situations. On the off chance that the power is created exclusively by coal plants, the well-to-wheel CO2 emanations of EVs are as yet like that of ICVs. Thusly, a few governments in various nations are advancing the acquisition of EVs with monetary impetuses. The supplanting of ICVs with EVs will offer the possibility to altogether diminish ozone depleting substance emanations. Thinking about every one of these issues, a few scientists have broadly read methodologies for the gigantic presentation of EVs into power frameworks. Up until now, there has been scant examination in the writing on EVs for public transportation, like cabs and transports. Specifically, public transportation is pivotal for current cultures with developing populaces. Public transportation was characterized as "a help given by open or private offices that is accessible to all people who pay the recommended passage.

#### **II.EXISTING METHOD**

In existing system, there is no any automated system to notify the live location of public bus to people and to control the crowd in public bus. Also due to increase in price of petrol and diesel, an alternative way of remedy is needed. Till now traffic is controlled by traffic cops and by using traffic lights. To solve these issues, we are going for proposed system.

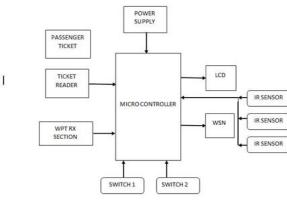
#### **III.PROPOSED METHOD**

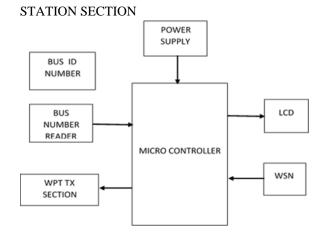
The proposed framework involves two areas to be specific Transport segment and Station segment. In transport area, ticket peruser goes about as a major information. The peruser peruses every traveler's going pass to screen passage and leave subtleties of each passenger. Micro regulator which is carried out in transport, figures traveler's entrance and leave subtleties through yield of ticket peruser. On the off chance that a transport leaves from a specific bus station, check of travelers is shipped off next transport stop through remote sensor quantity of travelers in transport to individuals hanging tight for that transport in second bus station. In station segment, transport id peruser is introduced to peruse each transport id number to confirm which transport is shown up to that specific transport stop. This data is additionally shipped off next transport stop through WSN and it is shown for public observing. Remote force move arrangement is introduced in each transport stop to supply electric charge to transport as it is considered as an electric vehicle. Charging unit in transport is covered by glass to shield travelers from any stun impacts. LCD is joined in both transport and station segments to advise different live situations with. Benefits

Elective approach to dispose of fuel cost issues. Simple to introduce in each bus stop.

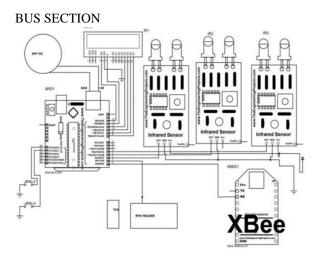
#### **IV-BLOCK DIAGRAM**



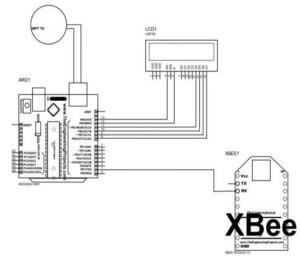




#### V.CIRCUIT DIAGRAM

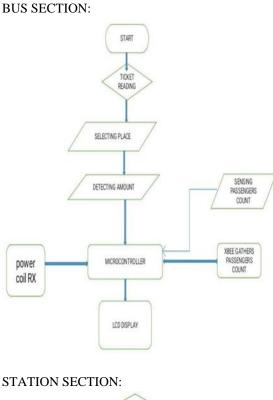


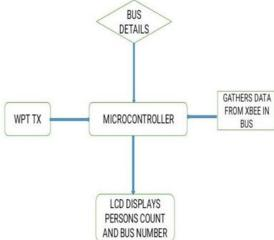
STATION SECTION



VI.FLOW CHART

# © June 2021 | IJIRT | Volume 8 Issue 1 | ISSN: 2349-6002

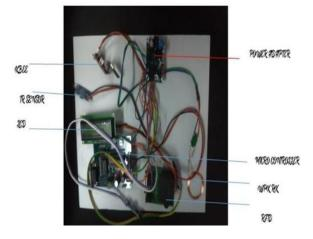




# VII.HARDWARE


## BUS SECTION:

In bus section the tag that the person having is read by the RFID tag reader. That will transforms it details to microcontroller. After this the details that having in microcontroller has displayed in LCD that connected. Then as per the code the microcontroller asks to select the place to go by using LCD display. By selecting certain place to reach the specified amount will be detected from the tag and the amount will be displayed. To count the person in the bus here we are placing sensors 28 in seats. Through which we can get the count in bus. All these details are stored in microcontroller. And XBee that we are connecting in microcontroller shares the information to the XBee in next station. For the transferring power the winding coils are placed in bus. This will works on the principle of inductive coupling. STATION SECTION



# STATION SECTION

In station whenever the bus reaches the station it will transfers power to the bus. Here the inductive coupling is started to work. By that whenever placing coil beside another coil it starts to passes charges that charges will be converted power and stores in battery in bus. Before that the XBee get the details from the XBee in bus and displays that in display. Here the count in the bus and details of the bus have been displayed in station. This make the road transportation better and traffic less within bus.



# © June 2021 | IJIRT | Volume 8 Issue 1 | ISSN: 2349-6002

# VIII.SOFTWARE

## A.EMBEDDED C:

Embedded C is intended to connect the presentation befuddle between Standard C and the implanted equipment and application engineering. It expands the C language with the natives that are required by signalpreparing applications and that are generally given by DSP processors. The plan of the help for fixed-point information types and named address spaces in Embedded C depends on DSP-C. DSP-C [1] is an industry-planned expansion of C with which experience was acquired since 1998 by different DSP makers in their compilers. For the improvement of DSP-C by ACE (the organization three of us work for), participation was looked for with inserted application planners and DSP producers. The Embedded C particular stretches out the C language to help unsupported installed processors in abusing the different location space usefulness, client characterized named address spaces, and direct admittance to processor and I/O registers. These highlights are regular for the little, inserted processors utilized in most customer items. The highlights presented by Embedded C are fixed-point and immersed number- crunching, portioned memory spaces, and equipment I/O tending to. The portraval we present here addresses the expansions from a language-plan point of view, instead of the developer or processor design viewpoint.

#### **B. ARDUINO ADE**


Arduino can detect the climate by getting contribution from an assortment of sensors and can influence its environmental factors by controlling lights, engines, and different actuators. The microcontroller on the board is customized utilizing the ArduinO programming language (in light of Wiring) and the Arduino advancement climate (in view of Processing). Arduino undertakings can be independent or they can speak with programming on running on a PC (for example Streak, Processing, MaxMSP).


Arduino is a cross-platoform program. You will need to adhere to various guidelines for your own OS. Keep an eye on the Arduino site for the most recent directions. http://arduino.cc/en/Guide/HomePage Whenever you have downloaded/unfastened the arduino IDE, you can plug the Arduino to your PC through USB cable.





#### BUS SECTION





## X.CONCLUSION

Electric vehicles will assume a critical part later on savvy lattice and are important for the decrease of dirtying gases in urban areas. Specifically, more consideration has been dedicated in the previous few years to the presentation of electric vehicles for public transportation. To accomplish a satisfactory mass presentation of these electric vehicles, it is fundamental to propose approaches that relieve matrix issues and improve power frameworks solidness.shrewd ticket peruser has made this framework more simpler and furthermore most secure mode for cash move. This dodges surge in transport transportaion during the voyaging and give exact data to the traveler about the transportation.

# REFERENCES

- J. A. Carrasco, B. Hogan, B. Wellman, and E. J. Miller, "Collecting social network data to study social activity-travel behavior: An egocentric approach," Environ. Plan. B, Plan, Des., vol. 35, no. 6, pp. 961–980, Dec. 2008.
- [2] R. SA, M. A. Karim, T. Z. Qiu, and A. Kim, "Origin-destination trip estimation from anonymous cell phone and foursquare data," in Proc. 94th Transp. Res. Board Annu. Meeting, Washington, DC, USA, Art. ID 15- 2379, 2015.
- Y. Shen, M. P. Kwan, and Y. Chai, "Investigating commuting flexibility with GPS data and 3D geovisualization: A case study of Beijing, China," J. Transp. Geogr., vol. 32, pp. 1–11, Oct. 2013.
- [4] G. Sagl, E. Delmelle, and E. Delmelle, "Mapping collective human activity in an urban environment based on mobile phone data," Cartogr. Geogr. Inf. Sci., vol. 41, no. 3, pp. 272–285, Feb. 2014.
- [5] C. Ratti, S. Williams, D. Frenchman, and R. M. Pulselli, "Mobile landscapes: Using location data from cell phones for urban analysis," Environ. Plan. B, Plan. Des., vol. 33, no. 5, pp. 727–748, Oct. 2006.
- [6] R. A. Becker et al., "A tale of one city: Using cellular network data for urban planning," IEEE Pervasive Comput., vol. 10, no. 4, pp. 18–26, Oct. 2011.
- [7] J. M. Krisp, "Planning fire and rescue services by visualizing mobile phone density," J. Urban Technol., vol. 17, no. 1, pp. 61–69, Mar. 2010.
- [8] J. Dargay, D. Gately, and M. Sommer, "Vehicle ownership and income growth, worldwide: 1960– 2030," Energy J., vol. 28, no. 4, pp. 143–170, 2007.
- [9] D. L. Greene, J. L. Hopson, and J. Li, "Have we run out of oil yet? Oil peaking analysis from an optimist's perspective," Energy Policy J., vol. 34, no. 5, pp. 515–531, Mar. 2006.
- [10] S. Zeadally, S. U. Khan, and N. Chilamkurti, "Energy-efficient networking: Past, present, and future," J. Supercomput., vol. 62, no. 3, pp. 1093– 1118, Dec. 2013.
- [11] J. Zhang, F. Wang, K. Wang, W. Lin, X. Xu, and C. Chen, "Data-driven intelligent transportation systems: A survey," IEEE Trans. Intell. Transport. Syst., vol. 12, no. 2, 2011.

- [12] M. A. Adelman, "The real oil problem," Regulation, vol. 27, no. 1, pp. 16–21, 2004.
- [13] M. Tubaishat, P. Zhuang, Q. Qi, and Y. Shang, Wireless Sensor Networks in Intelligent Transportation Systems. Columbia, MO: Univ. of Missouri, 2009.
- [14] X.Tao, C. Jiang, and Y. Han, "Applying SOA to intelligent transportation system," in Proc. IEEE Int. Conf. Services Computing, Orlando, FL, 2005.
- [15] K. H. Chen, C. R. Dow, D. J. Lin, C. W. Yang, and W. C. Chiang, "An NTCIP-based semantic ITS middleware for emergency vehicle preemption," Proc. IEEE Conf. Intelligent Transportation Systems, 2008.
- [16] "Final report of the service-oriented architecture working group," ESafety Forum Working Group on SOA, Brussels, Germany, Tech. Rep. Feb. 2010.
- [17] P. Kumar, S. Varum, and D.Reddy, "Advanced traveler information system for hyderabad city," IEEE Trans. Intell. Transport.Syst., vol. 6, Mar. 2006.
- [18] A. Bahga and V. Madisetti, "Cloud-based information technology framework for data driven intelligent transportation systems," J. Transp. Technol., 2013.